THINGS TO DO **WITH MYCITI**



1. Gardens Skate Park

This award-winning skate park is under a bridge in Mill Street next to the MyCiTi Gardens station.

Route: **101** , **103** , **104** or **111**

Closest stop: Gardens station

2. Labia Theatre

This independent movie theatre is situated in Orange Street, Gardens. When it opened in 1949, it hosted performing arts and later added screens to become a cinema. One of the advantages of the Labia is that you can enjoy a meal while watching your movie.

Route: **101** or **111**

Closest stop: Government Avenue

3. Planetarium

Get a truly world-class experience at the Planetarium. Its new multi-sensory digital dome will give you a greater appreciation of the beauty of the night skies and a whole lot more.

Route: **101** or **111**

Closest stop: Michaelis

4. Iziko South African Museum

Over the last 200 years, scientists at the South African Museum have been adding to the collection of almost two million items. At a very affordable price, you can view specimens ranging from over 700 million years old to as recent as a few days old.

Route: **101** or **111**

Closest stop: Michaelis

9. Church Square, Iziko Slave Lodge and The Slave Tree

In the 1700s Cape Town was home to many slaves. The Iziko Slave Lodge, which used to house slaves, has an exhibition called "human wrongs to human rights". On historic Church Square nearby there's a memorial to slavery and a plaque marking the tree under which slaves were auctioned.

Route: **106** , **107** or **113**

Closest stop: Groote Kerk

10. St George's Cathedral

When visiting the Anglican Cathedral, you will get to see the Crypt with its exhibition recalling the peace marches that preceded the release of former President Nelson Mandela. Also, a piece of the historic Berlin Wall can be viewed across the way in St George's Mall.

Route: **106** , **107** or **113**

Closest stop: Groote Kerk

11. Greenmarket Square

Surrounded by street cafés and restaurants, this outdoor market is a must for any visitor. While there you can also visit the Pan African Market on Long Street for décor items and souvenirs with an authentic African flavour, including wooden figurines, beaded items, and colourful artworks. You can also immerse yourself in the nearby Church Street art galleries and stalls.

Route: **111**

Closest stop: Longmarket

12. Long Street

Long Street is the heartbeat of Cape Town's nightlife. It offers a variety of restaurants ranging from Kurdish, Chinese, Mozambican and Indian, with many clubs and bars to choose from. If you can't find anything you like, there are also some great eating places nearby in Loop and Bree streets.

Route: **111**

selection of trees, lawns, a popular restaurant,

a rose garden, and heritage vegetable gardens.

It also houses the South African National Art

Gallery, Iziko South African Museum and the Planetarium. The garden also offers free Wi-Fi.

District Six was a densely populated suburb

apartheid-era Group Areas Act, the site was

identified for forced removals. The museum

near the city centre. Due to the infamous

tells the story of that time and houses

memorabilia and artefacts from former

Route: **101** , **103** , **104** or **111**

Closest stop: Lower Buitenkant

Nelson Mandela Statue After being freed from his 27-year

erected on the very same balcony.

8. The Castle of Good Hope

incarceration, Nelson Mandela made his first

the City Hall balcony. To commemorate this

pivotal moment in South Africa's journey to

democracy, a statue of this great leader was

Built in 1659, the Castle of Good Hope is South

Africa's oldest colonial building. When built it was on the edge of the city's shoreline. Today

it houses a military museum, William Fehr's

collection of paintings and the Cape Town

public speech on 11 February 1990 from

7. City Hall and the

Route: **102** or **112**

Closest stop: Darling

Highlanders Regiment.

Route: **102** , **112** or **261**

Closest stop: The Castle or Castle

Route: **106** , **107** or **113**

Closest stop: Groote Kerk

6. District Six Museum

Closest stop: Mid Long or Upper Long

13. Bo-Kaap

Explore this historic district, with its colourful homes, cobbled streets, spice shops, and mosques.

Route: **101**

Closest stop: Church

14. Artscape Theatre Centre

If the performing arts are more to your liking then Artscape is just for you. Undoubtedly the main performing arts centre in Cape Town. it is the home of ballet, opera and plays of every genre. Visit www.artscape.co.za to find out what's on.

Route: T01

Closest stop: Civic Centre station

15. V&A Waterfront Silo District

The V&A Waterfront's Silo District, completed in 2017, has become the new art and cultural hub of Cape Town. The iconic Zeitz Museum of Contemporary Art Africa, which houses more than 100 galleries, and the many other shopping and culinary attractions make the Silo District a must see for any visitor.

Route: **104** or **116**

Closest stop: Waterfront Silo

16. Two Oceans Aquarium

Featuring some of the finest aquatic exhibits Cape Town has to offer, the Two Oceans Aquarium will enthral you and the whole family with more than 3 000 living sea animals. It also hosts regular sleepovers for children and raises awareness of environmental issues

Route: **104**

Closest stop: Aquarium

17. The V&A Waterfront

The V&A Waterfront has so much to offer from shops, restaurants and children's play areas to live entertainment, cinemas, hotels and spas. The Nelson Mandela Gateway at the Clock Tower is the gateway to Robben Island where former President Nelson Mandela and others were imprisoned. There are a variety of boat trips and harbour cruises on offer

Route: **T01** , **104** or **113**


Closest stop: Nobel Square or Waterfront

18. Mouille Point and Green Point Park

In this area, situated between the V&A Waterfront and Sea Point, there's a beachfront zone of family-friendly activities and one of the city's best-loved parks.

Route: **T01** or **104**

Closest stop: Stadium or Lighthouse



19. Sea Point Promenade

Enjoy the picturesque scenery while strolling along the Atlantic Ocean seafront. You can also grab an ice-cream or a bite to eat near the Pavilion or take a dip in the famous public pool.

Route: **104**

Closest stop: Three Anchor Bay to Queens Beach

20. Clifton beaches

While away a sunshine day and plunge into the bracing water at Clifton's famous beaches. Perfect for picnics but remember no alcohol is allowed on the beach.

Route: **108** or **109**

Closest stop: Clifton – Clifton 4th

21. Camps Bay

Camps Bay is perfect for a day at the beach. It offers white sandy beaches, a tidal pool, mountain views, plenty of restaurants and trendy bars for sundowners.

Route: **106** , **107** , **108** or **109**

Closest stop: Camps Bay or Whale Rock

22. Hout Bay Harbour

This working harbour serves the tuna and crayfish industry but is also a popular tourist attraction that offers boat trips to Duiker Seal Island. Explore the harbour and take a break to enjoy fresh fish and chips for lunch.

Route: **108**

Closest stop: Fishmarket

23. Bay Harbour Market

This popular market situated in the Hout Bay harbour is near the beach and offers food, gifts and music.

Route: **108**

Closest stop: Atlantic Skipper

24. Lion's Head

Situated 750m above sea level, Lion's Head and Signal Hill are ideal for day-time activities like hiking, paragliding, hang-gliding or microlighting. The walk up the head itself requires a moderate level of fitness and the unpredictable weather means you always need a light jacket and water. These sites provide breathtaking views of Table Mountain, the city and the Atlantic coastline.

Route: **106** or **107**





Visit the icon of Cape Town, the majestic Table Mountain. Take the cableway to the summit, or walk or cycle instead. If you're feeling adventurous, hike up Skeleton Gorge to take advantage of vistas of the city and sea.

Route: **110**

Closest stop: Upper Tafelberg

26. Deer Park

Take some time away from the hustle and bustle of city life by visiting Deer Park. Situated in Vredehoek on the slopes of the mountain, the nature reserve offers the perfect setting for a relaxing stroll, picnic or cycle ride. There's also a children's play park, great views and coffee shops.

Route: **101** or **111**

Closest stop: Herzlia

27. The Woodstock Foundry

This is a working industrial art foundry where you will find a licensed restaurant, a coffee roaster and café, a botanical florist, high-end designer furniture, arty décor for home and office, designer jewellery for every occasion

Route: **261**

Closest stop: Lower Church

28. Old Biscuit Mill

Great design and scrumptious food are to be found at the Old Biscuit Mill. Don't miss the Neighbourgoods Market on Saturdays.

Route: **261**

Closest stop: Biscuit Mill

29. Lookout Hill

Khayelitsha is one of Cape Town's biggest townships. Take in the view from the top of Lookout Hill, stop by a restaurant, feast on the local cuisine and shop for handmade crafts at stalls in the area.

Route: D01 or D02

Closest stop: Kuyasa

30. Trampoline Park

Looking for a perfect way to release some pent-up energy? Then look no further than Jump Around indoor trampoline park. You can also choose to play soccer, dodgeball or basketball.

Route: T01

Closest stop: Zoarvlei station

36. Rietvlei Wetlands Situated close to Table View and Milnerton,

the Rietvlei Wetlands is a great place to 31. Milnerton Flea Market experience nature with walking trails, birdwatching, braai spots, and picnic Although it was originally located in Milnerton, areas. There is also a lake that is used for this quirky flea market is now in Marine Drive, Paarden Eiland. If you're after a bargain there windsurfing and sailing. are lots on offer and the market is child- and Route: T01

Closest stop: Grey station

37. Milnerton Water Park

The perfect family venue with braai facilities, a swimming pool, water slides, mini-golf, and chess.

Route: T01

Closest stop: Table View station

38. Bloubergstrand

This beach, with its postcard scenery, is ideal for fun water sports while Marine Drive along the beachfront is also a great place to walk and immerse yourself in the beauty. There are world-class kitesurfing competitions and the option to try this adrenaline sport with the help of a kitesurfing school on the beachfront.

Route: **214**

Closest stop: Marine to Seal

39. Big Bay

Intaka, meaning 'birds' in Xhosa, is a bird A must for surfers, this sheltered bay is a perfect place to spend a day on the beach with sanctuary and wetland right in the heart of Century City. It is home to 120 bird species, family and friends – surfing, swimming and soaking up the sun. 213 plant species and an educational ecocentre. Take your kids along or simply get

Route: **262** Closest stop: Central Park

away from the busy city life and enjoy a

35. Killarney Race Track

Head over to the city's premier motor-racing track for an adrenaline rush.

Route: T01 or T04

animal-friendly.

Closest stop: Zoarvlei station

The beach and sheltered lagoon area

Closest stop: Lagoon Beach station

33. Canal Walk Shopping Centre

Canal Walk is a shopper's dream with more

than 400 shops to choose from. It also has

a wide variety of restaurants, a kids games'

area and a movie theatre for a fun day out

Closest stop: Canal Walk North or South

are perfect for family fun. There are also

restaurants nearby when hunger strikes.

32. Lagoon Beach

Route: T01

Route: T01

with the family

Route: **261** or **D08**

34. Intaka Island

leisurely stroll.

Closest stop: Killarney station

Route: **214**


Closest stop: Big Bay

40. Melkbosstrand

This coastal village has lots to offer visitors including kayaking, swimming, kitesurfing, fishing, and windsurfing — with spectacular views, seaside restaurants, and even a paintball field.

Route: **214** or **T03**

Closest stop: Melkbosstrand station



YOUR GUIDE TO MYCITI

MyCiTi is Cape Town's safe, reliable, convenient bus system. Buses operate up to 18 hours a day. You need a **my**connect card, but the system is easy to use once you know how.

Get your myconnect card

Everyone needs their own **my**connect card to travel. Buy yours for R35 from MyCiTi station kiosks and some shops.

Load money on your card for travel
Load any amount as Standard, or save with Mover and discounted travel packages.

	REGULAR USE			OCCASIONAL USE	
	Standard	Mover	Monthly Pass	Off-Peak Travel (OPT)	Day Pass
Ideal for	Fares and making small purchases	Cost-effective, regular travel (save up to 30%)	Cost-effective, regular travel over long distances	Exploring the city on weekends and public holidays	Exploring at any time, on any day
Load	Any amount (load fees apply)	Mover packages (R35, R50 R60, R80, R100, R150, R200, R300, R400, R600)	Monthly Pass (R850)	OPT1 (R41) OPT3 (R118) OPT7 (R221)	One-day (R97) Three-day (R243) Seven-day (R533)
Valid for	3 years	3 years	1 month from a date of your choice	1, 3 or 7 consecutive calendar days	1, 3 or 7 consecutive calendar days
Fares	Standard fares apply	Mover fares apply (save up to 30%)	Unlimited travel anywhere, at any time	Unlimited travel (except Airport) during the off-peak*	Unlimited travel (except Airport) at any time*
Get it at	Station kiosks, retailers, Absa cash-accepting ATMs	Station kiosks, retailers, Absa cash-accepting ATMs	Station kiosks	Station kiosks	Station kiosks

^{*}For prices and more information about these packages including travel to and from the Airport, see www.myciti.org.za

Tap in and Tap out

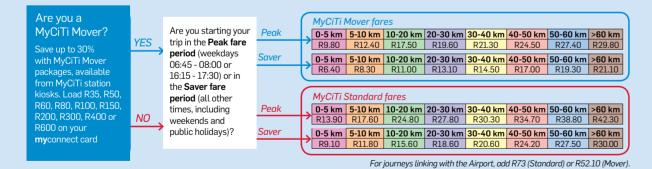
Start your tri

Tap in by holding your card against the validator as you enter a station or board a bus at a stop.

End your trip

Tap out by holding your card against the validator as you leave a station or exit a bus at a stop.

Fares – how much will my journey cost?
You pay for the distance you travel, which is calculated from where you tap in to where you tap out.



Plan your journey and save

You pay more in the Peak fare period (weekdays 06:45-08:00 and 16:15-17:30), and less at all other times including weekends and public holidays (the Saver fare period). You are charged Peak or Saver fares depending on when you start your trip.

Changing buses

Change from one route to another, and only pay one fare. Tap out at a station or on a bus and tap in again within 45 minutes to continue your journey. To change buses inside a station, make your way from one bus to another without tapping.



